### Versatile Topo-Bathymetric Airborne Laser Scanner with Online Waveform Processing and Full Waveform Recording

# RIEGL VQ®-840-GL

- for combined topographic and bathymetric airborne and UAV-based survey
- high accuracy ranging based on echo digitization and online waveform processing with multiple-target capability
- concurrent comprehensive full waveform storage for all measurements for subsequent full waveform analysis
- high spatial resolution due to measurement rate of up to 200 kHz and high scanning speed of up to 100 scans/sec
- integrated inertial navigation system (optional)
- integrated digital camera (optional)
- compact, lightweight and robust housing compliant with typical hatches in aircrafts and with stabilized platforms

The *RIEGL*<sup>®</sup> VQ-840-GL is a fully integrated, compact airborne laser scanner for combined topographic and bathymetric surveying. The proven form factor and the use of very lightweight material enable a reduced weight of less than 10kg (22lbs), making the VQ-840-GL suitable for integration into crewed aircraft and UAVs.

The scanner carries out laser range measurements for high resolution surveying of underwater topography with a narrow, visible green laser beam, emitted from a pulsed laser source. Subject to clarity, at this particular wavelength the laser beam penetrates water enabling measurement of submerged targets.

The distance measurement is based on the time-of-flight measurement with very short laser pulses and subsequent echo digitization and online waveform processing. To handle target situations with most complex multiple echo signals, beside the online waveform processing the digitized echo waveforms can be stored on the removable data storage card for subsequent off-line full waveform analysis.

The laser beam is deflected in an elliptic scan pattern and hits the water surface at an incidence angle with low variation.

The VQ-840-GL can be complemented with an inertial navigation sensor for subsequent estimation of the instrument's location and orientation. As a further option a high-resolution digital camera can be integrated.

The rugged internal mechanical structure together with the dust- and splash water proof housing enables long-term operation on airborne platforms.

#### Typical applications include

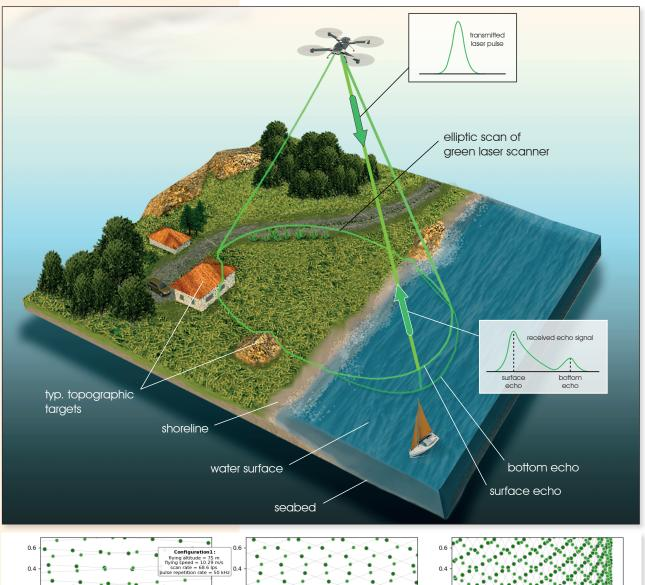
- coastline and shallow water mapping
- surveying for hydraulic engineering
- hydro-archeological-surveying
- river surveying
- repeated survey of water reservoirs

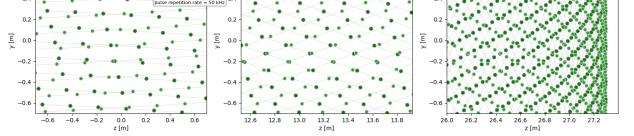


visit our website www.riegl.com

## Airborne Laser Scanning

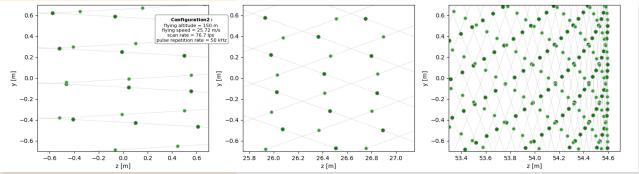
## RIEGL VQ-840-GL Scan Pattern





#### Point pattern and density for UAV applications

flying altitude 75 m, flying speed 10 m/sec, scan rate 69 lps, pulse repetion rate 50 kHz, average point density: 92 points/sqm grey lines: scan trace on ground, green dots: points on the ground (dark green: forward look, light green: backward look)

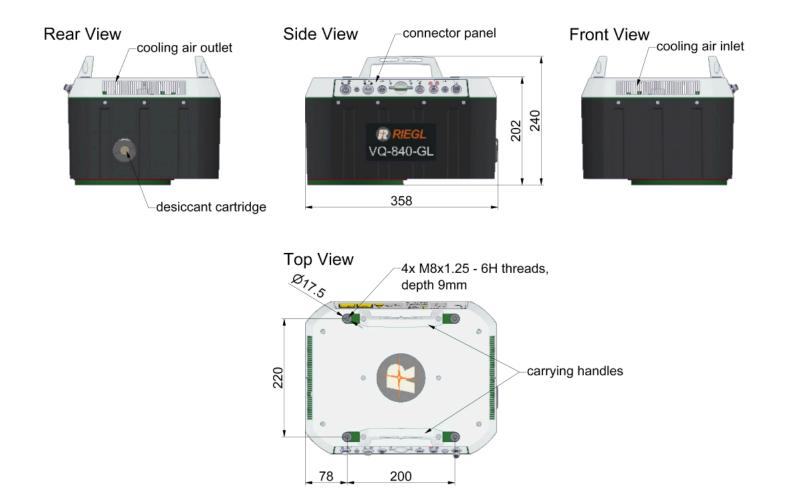


#### Point pattern and density for helicopter applications

flying altitude 150 m, flying speed 26 m/sec, scan rate 77 lps, pulse repetition rate 50 kHz, average point density: 18 points/sqm grey lines: scan trace on ground, green dots: points on the ground (dark green: forward look, light green: backward look)


## RIEGL VQ-840-GL Main Dimensions





dimensions in mm

#### RIEGL VQ-840-GL Perspective View



## RIEGL VQ-840-GL Installation Examples

Complemented by an optional IMU/GNSS system and an optional high-resolution digital camera, the *RIEGL* VQ-840-GL represents a fully integrated system with low weight for integration on various aircraft platforms including UAVs.



*RIEGL* VQ-840-GL (with external IMU) installed on GSM-4000 stabilized platform to be used in a helicopter or fixed-wing aircraft

## RIEGL VQ-840-GL Technical Data

#### **Export Classification**

The Topo-Bathymetric Airborne Laser Scanner VQ-840-GL has been designed and developed for commercial topographic, hydrographic and bathymetric surveying applications.

#### Laser Product Classification

Class 3B Laser Product according to IEC60825-1:2014 The following clause applies for instruments delivered into the United States: Complies with 21 CFR 1040.10 and 1040.11 except for conformance with IEC 60825-1 Ed.3., as described in Laser Notice No. 56, dated May 8, 2019.

WARNING- VISIBLE AND INVISIBLE LASER RADIATION ACOLO PEROGINET ON FAM. WARNING- VISIBLE AND INVISIBLE DASE DURATION APPROX 15 ms

to be found on site http://www.wassenaar.org.

15 m

3) provided that the instrument is mounted on a moving platform

2) beam divergence 6 mrad, laser PRR 50kHz

1) NOHD ... Nominal Ocular Hazard Distance

#### Range Measurement Performance

Measuring Principle

NOHD 1) 2) 3)

echo signal digitization, online waveform processing, full waveform recording, time-of-flight measurement, multiple target capability

The VQ-840-GL is subject to export restrictions as set up by the Wassenaar Arrangement.

restrictions of the Wassenaar Arrangement. The corresponding position number is 6A008j3.

Within the European Union, (Regulation (EU) No. 2021/821) implements the export

It is classified as dual-use good according to position number 6A8j3 of the official Dual-Use-List

Measurement Rate 4)	200 kHz	100 kHz	50 kHz	5 kHz 7)	0.5 kHz 7)
Max. Water Depth Penetration in Secchi Depths <sup>5) 6</sup> (Flight altitude 75m above water level)	1.7	1.8	2.0	2.2	2.5
Minimum Range Accuracy <sup>8) 10)</sup> Precision <sup>9) 10)</sup> Laser Pulse Repetition Rate Echo Signal Intensity Number of Targets per Pulse Laser Wavelength Laser Beam Divergence Receiver Field of View Laser Beam Footprint (Gaussian Beam Definition)	20 m 20 mm 15 mm 50 kHz to 200 kHz for each echo signal, high-resolution 16 bit intensity information is provided online waveform processing: up to 15 <sup>11)</sup> 532 nm, green selectable, 1 up to 6 mrad <sup>12)</sup> selectable, 3 up to 18 mrad 50 mm @ 50 m, 100 mm @ 100 m, 150 mm @ 150 m <sup>13)</sup>				
Scanner Performance Scanning Mechanism Scan Pattern Off Nadir Scan Angle Range Scan Speed (selectable) Angular Step Width $\Delta \ \vartheta$ (selectable) between consecutive laser shots Angle Measurement Resolution	rotating scan mirror nearly elliptic $\pm 20^{\circ} = 40^{\circ}$ perpendicular to flight direction, $\pm 14^{\circ} = 28^{\circ}$ in flight direction 10 - 100 lines/sec (Ips) <sup>14)</sup> 0.018° $\leq \Delta \vartheta \leq 0.72^{\circ}$ (for PRR 50 kHz) <sup>15)16)</sup> 0.001° (3.6 arcsec)				
<ol> <li>founded values</li> <li>The Secchi depth is defined as the depth at which a standard black and white disc deployed into the water is no longer visible to the human eye.</li> <li>The depth performance is specified for bright targets with size in excess of the laser beam diameter and for clear atmospheric conditions.</li> <li>Waveform averaging applied in postprocessing, Laser PRR=50kHz</li> <li>Accuracy is the degree of conformity of a measured quantity to its actual (true) value.</li> <li>Precision, also called reproducibility or repeatability, is the degree to which further measurements show the same result.</li> </ol>	<ol> <li>One sigma @ 150m rounded values</li> <li>If the laser beam hits, in part, more than one target, the laser's pulse power is split accordingly. Thus, the achievable range ist reduced.</li> <li>Measured at the 1/e<sup>2</sup> points. 1.0 mrad corresponds to an increase of 100 mm of beam diameter per 100 m distance.</li> <li>The laser beam footprint values correspond to a beam divergence of 1mrad.</li> <li>One line corresponds to a full revolution (360°) of the scan mechanism which can be split into two use defined segments.</li> <li>The angular step width depends on the selected laser PRR.</li> <li>The maximum angular step width is limited by the maximum scan rate.</li> </ol>				
General Technical Data Power Supply Input Voltage Power Consumption Main Dimensions (L x W x H) Weight	18 - 34 V DC typ. 110 W max. 220 W 358 mm x 292 r	nm x 202 mm			
LiDAR sensor (without optionally integrated components) additional system integration components optionally integrated APX-20 with IMU90 optionally integrated APX-20 with IMU82 optionally integrated camera Humidity Protection Class Max. Flight Altitude <sup>17)</sup> operating / not operating Temperature Range		g plash-proof m) above Mear	n Sea Level (MSL)		
operation / storage 17) for standard atmospheric conditions: 1013 mbar, +15°C at sea level	-10°C up to +40	)°C / -20°C up to	+50°C		

## RIEGL VQ-840-GL Technical Data (Optional Components)

IMU/GNSS (optional) IMU Accuracy <sup>1)</sup> Roll, Pitch Heading IMU Sampling Rate Position Accuracy (typ.) horizontal / vertical	0.015° 0.035° 200 Hz <0.05 m / <0.1 m
Integrated Digital Camera (optional) <sup>2)</sup> RGB Camera Sensor Resolution Sensor Dimensions (diagonal) Focal Length of Camera Lens Field of View (FOV) Interface	12 MPixel / 24 MPixel 17.5 mm (4112 x 3008 px) 16 mm approx. 47° x 36° GigE
Data Interfaces Configuration Scan Data Output GNSS Interface <sup>3)</sup> General IO & Control Camera Interface Removable Storage Card Internal Data Storage	LAN 10/100/1000 Mbit/sec, LAN 10/100/1000 Mbit/sec, high speed data link to <i>RIEGL</i> DR1560ii (optional) <sup>4)</sup> Serial RS-232 interface for data string with GNSS-time information, ITL input for 1 PPS synchronization pulse 1x TTL input/output, 1x Serial RS-232 Interface, 1x Remote on/off 1x GNSS RS-232 Tx & PPS, Power, Trigger, Exposure CFast®, up to 240 GByte (optional) <sup>4)</sup> 2 TB SSD
<ol> <li>accuracy specifications for post-processed data</li> <li>Please note: adding optional features will enhance the overall weight of the system</li> </ol>	<ul> <li>3) to be used for external GNSS receiver</li> <li>4) only one single option (CFast or data recorder interface) can be implemented</li> </ul>



**RIEGL Laser Measurement Systems GmbH** Horn, Austria

Phone: +43 2982 4211 | www.riegl.com

**RIEGL USA Inc.** Winter Garden, Florida, USA Phone: +1 407 248 9927 | www.rieglusa.com RIEGL Japan Ltd. | www.riegl-japan.co.jp RIEGL China Ltd. | www.riegl.cn RIEGL Australia Pty Ltd. | www.riegl.com RIEGL Canada Inc. | www.riegl.canada.com RIEGL UK Ltd. | www.riegl.co.uk



Copyright *RIEGL* Laser Measurement Systems GmbH © 2024 – All rights reserved. Use of this data sheet other than for personal purposes requires *RIEGL's* written consent. This data sheet is compiled with care. However, errors cannot be fully excluded and alternations might be necessary.

Data Sheet, *RIEGL* VQ-840-GL, 2024-03-26