High Performance Topo-Bathymetric Airborne Laser Scanner with Online Waveform Processing and Full Waveform Recording

RIEGL VQ®-860-

excellent depth performance

- large operational envelope with typical flight altitudes from 75 m to 600 m
- high accuracy ranging based on echo digitization and online waveform processing with multiple-target capability
- concurrent comprehensive full waveform storage of all measurements for subsequent full waveform analysis
- high spatial resolution due to measurement rates of up to 100 kHz and high scanning speed of up to 100 scans/sec
- INS/GNSS system and digital camera (optionally integrated)
- compact and robust design
- high autonomy provided by large internal storage capacity
- provides operational mode with reduced laser power to adapt to eye-safety requirements in sensitive areas

The *RIEGL*[®] VQ-860-G airborne laser scanner with increased performance enhances depth penetration in surveying inland waters and near shore waters for even more efficiency in bathymetric applications. The complete system is offered with an optionally integrated and factory-calibrated INS/GNSS system and a digital camera.

The *RIEGL* VQ-860-G is a compact and versatile system designed for straight forward integration on crewed aircraft. Weighing only 15 kg (33 lbs), integration into drones is also possible. Parametrization of the instrument allows high operational flexibility in order to adapt performance ideally to the survey project, with regards to the carrier aircraft's altitude and speed as well as the mission objective. The rugged internal mechanical structure together with the dust- and splash water proof housing enable long-term operation on airborne platforms.

The scanner carries out laser range measurements for high resolution surveying of underwater topography with a narrow, visible green laser beam, emitted from a pulsed laser source. Subject to clarity, at this particular wavelength the laser beam penetrates water enabling measurement of submerged targets on the seafloor and in the water column.

Typical applications include

- coastline cartography
- detection of submerged and floating targets
- surveying for hydraulic engineering
- hydro-archeological surveying
- challenging surveying situations in river mapping

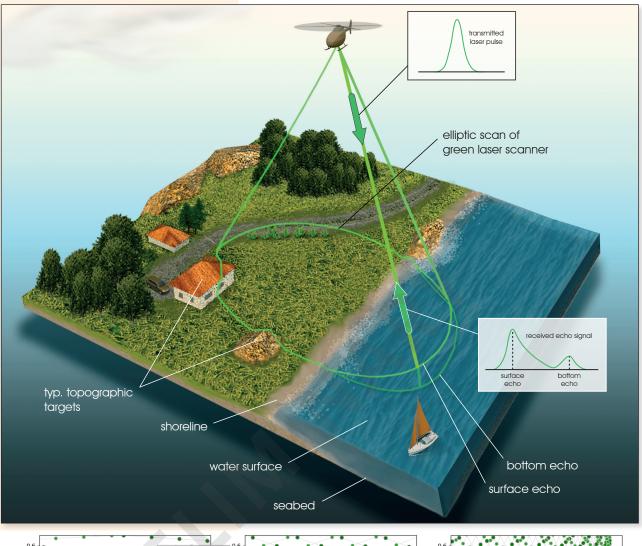
visit our website www.riegl.com

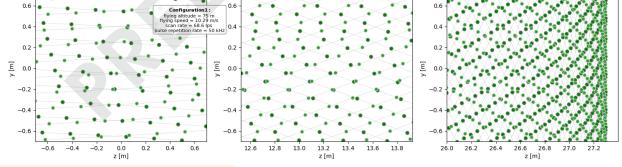


Airborne Laser Scanning

Preliminary Data Sheet

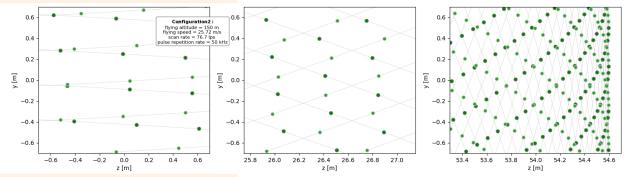
RIEGL VQ-860-G Scan Pattern





Point pattern and density for UAV applications

flying altitude 75 m, flying speed 10 m/sec, scan rate 69 lps, pulse repetion rate 50 kHz, average point density: 92 points/sqm grey lines: scan trace on ground, green dots: points on the ground (dark green: forward look, light green: backward look)



Point pattern and density for helicopter applications

flying altitude 150 m, flying speed 26 m/sec, scan rate 77 lps, pulse repetition rate 50 kHz, average point density: 18 points/sqm grey lines: scan trace on ground, green dots: points on the ground (dark green: forward look, light green: backward look)

RIEGL VQ-860-G Measurement Principle and Optional Equipment

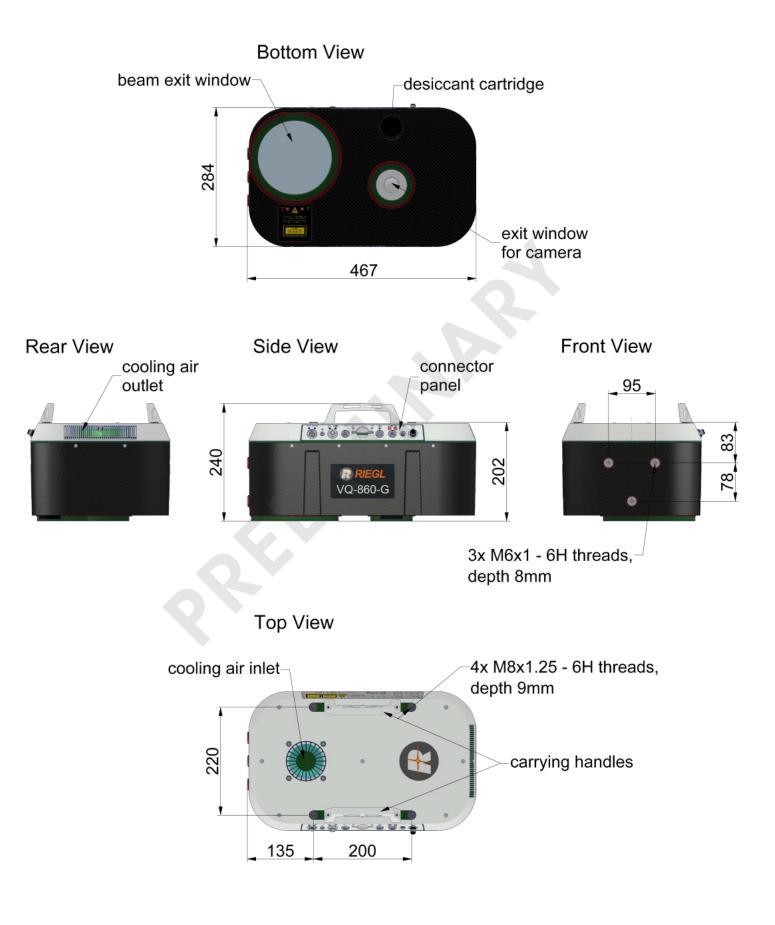
Measurement Principle

The laser beam is deflected in order to generate a nearly elliptic scan pattern and hits the water surface at an incidence angle with low variation. The distance measurement is based on the time-of-flight measurement with very short laser pulses and subsequent echo digitization and online waveform processing. To handle target situations with most complex multiple echo signals, beside the online waveform processing the digitized echo waveforms can be stored internally or on the removable data storage card for subsequent off-line full waveform analysis.

Optional Equipment

The VQ-860-G can be complemented with an inertial navigation sensor for subsequent estimation of the instrument's location and orientation. As another option a high-resolution digital camera can be integrated to supplement the data gained by the laser scanner.





dimensions in mm

RIEGL VQ-860-G Technical Data

Export Classification

The Topo-Bathymetric Airborne Laser Scanner VQ-860-G has been designed and developed for commercial topographic, hydrographic and bathymetric surveying applications.

Laser Product Classification

Class 3B Laser Product according to IEC60825-1:2014 The following clause applies for instruments delivered into the United States: Complies with 21 CFR 1040.10 and 1040.11 except for confor-mance with IEC 60825-1 Ed.3., as described in Laser Notice No. 56, dated May 8, 2019.

NOHD 1) 2) 3)

NOHD ... Nominal Ocular Hazard Distance
 beam divergence 6 mrad, laser PRR 50kHz

The VQ-860-G is subject to export restrictions as set up by the Wassenaar Arrangement. It is classified as dual-use good according to position number 6A8j3 of the official Dual-Use-List to be found on site http://www.wassenaar.org. Within the European Union, (Regulation (EU) No. 2021/821) implements the export

restrictions of the Wassenaar Arrangement. The corresponding position number is 6A008j3.

for System with Green Laser Scanner and optional Laser Rangefinder



50 m/20 m (reduced mode)

3) provided that the instrument is mounted on a moving platform

Range Measurement Performance

Measuring Principle

echo signal digitization, online waveform processing, full waveform recording, time-of-flight measurement, multiple target capability

Measurement Rate 4)	50 kHz (reduced)	100 kHz	50 kHz	5 kHz 7)	0.5 kHz ⁷)
Max. Water Depth Penetration in Secchi Depths ^{5) 6)} (Flight altitude 75m above water level)	2.0	2.3	2.5	2.7 (enhanced	3.0 by averaging)
Minimum Range Accuracy ^(B) 10) Precision ^{9) 10)} Loser Pulse Repetition Rate Echo Signal Intensity Number of Targets per Pulse Laser Wavelength Laser Beam Divergence Receiver Field of View Laser Beam Footprint (Gaussian Beam Definition)	20 m 20 mm 15 mm 50 kHz to 100 kHz for each echo signal, high-resolution 16 bit intensity information is provided online waveform processing: up to 15 ¹¹ 532 nm, green selectable, 1 up to 6 mrad ¹² selectable, 3 up to 18 mrad 50 mm @ 50 m, 100 mm @ 100 m, 150 mm @ 150 m ¹³				
Scanner Performance Scanning Mechanism Scan Pattern Off Nadir Scan Angle Range Scan Speed (selectable) Angular Step Width Δ θ (selectable) Detween consecutive laser shots Angle Measurement Resolution	rotating scan mirror nearly elliptic $\pm 20^{\circ} = 40^{\circ}$ perpendicular to flight direction, $\pm 14^{\circ} = 28^{\circ}$ in flight direction 10 - 100 lines/sec (lps) ¹⁴) $0.018^{\circ} \le \Delta \ \vartheta \le 0.72^{\circ}$ (for PRR 50 kHz) ¹⁵⁾¹⁶) 0.001° (3.6 arcsec)				
 founded values The Secchi depth is defined as the depth at which a standard black and white disc deployed into the water is no longer visible to the human eye. The depth performance is specified for bright targets with size in excess of the laser beam diameter and for clear atmospheric conditions. 	achievable rang 12) measured at the per 100 m distar 13) The laser beam	n hits, in part, more the le ist reduced. 2 1/e ² points, 1.0 mra nce footprint values corre	GL test conditions han one target, the lase d corresponds to an inc espond to a beam diver ion (360°) of the scan m	rease of 100 mm of gence of 1mrad.	beam diameter

 The lase beam boopin values consport to a beam avergence of milda.
 One line corresponds to a full revolution (360°) of the scan mechanism which can be split into two user (a) One line consistence of a numerical section of the resolution (section of the resolution) and the resolution of the resolutio

conditions. waveform averaging applied in postprocessing, Laser PRR=50kHz Accuracy is the degree of conformity of a measured quantity to its actual (true) value. Precision, also called reproducibility or repeatability, is the degree to which further measurements show the same result. 9)

8)

General Technical Data	
Power Supply Input Voltage	18 - 34 V DC
Power Consumption	typ. 180 W
	max. 260 W
Main Dimensions (L x W x H)	467 mm x 284 mm x 202 mm
Weight	approx. 15 kg
	<18.5 kg (with INS/GNSS and camera)
Humidity	non condensing
Protection Class	IP64, dust and splash-proof
Max. Flight Altitude ¹⁷⁾	
operating / not operating	18 500 ft (5 600 m) above Mean Sea Level (MSL)
Temperature Range	
operation / storage	-10°C up to +40°C / -20°C up to +50°C

17) for standard atmospheric conditions: 1013 mbar, +15°C at sea level

RIEGL VQ-860-G Technical Data (Optional Components)

INS/GNSS (optional) IMU Accuracy ¹⁾ Roll, Pitch Heading IMU Sampling Rate Position Accuracy (typ.) horizontal / vertical	0.015° 0.035° 200 Hz <0.05 m / <0.1 m
Integrated Digital Camera (optional) RGB Camera Sensor Resolution Sensor Dimensions (diagonal) Focal Length of Camera Lens Field of View (FOV) Interface	12 MPixel / 24 MPixel 17.5 mm (4112 x 3008 px) 16 mm approx. 47° x 36° GigE
Data Interfaces Configuration Scan Data Output GNSS Interface ²⁾ General IO & Control Camera Interface Removable Storage Card Internal Data Storage	LAN 10/100/1000 Mbit/sec, LAN 10/100/1000 Mbit/sec, high speed data link to <i>RIEGL</i> DR1560ii (optional) ³⁾ Serial RS-232 interface for data string with GNSS-time information, TTL input for 1 PPS synchronization pulse 1x TTL input/output, 1x Serial RS-232 Interface, 1x Remote on/off 1x GNSS RS-232 Tx & PPS, Power, Trigger, Exposure CFast®, up to 1 TByte (optional) ³⁾ 2 TB SSD

accuracy specifications for post-processed data
 to be used for external GNSS receiver

3) only one single option (CFast or data recorder interface) can be implemented



RIEGL Laser Measurement Systems GmbH Horn, Austria

Phone: +43 2982 4211 | www.riegl.com

RIEGL USA Inc. Winter Garden, Florida, USA Phone: +1 407 248 9927 | www.rieglusa.com

RIEGL Japan Ltd. | www.riegl-japan.co.jp RIEGL China Ltd. | www.riegl.cn RIEGL Australia Pty Ltd. | www.riegl.com RIEGL Canada Inc. | www.rieglcanada.com RIEGL UK Ltd. | www.riegl.co.uk



Copyright RIEGL Laser Measurement Systems GmbH @ 2024 – All rights reserved. Use of this data sheet other than for personal purposes requires RIEGL's written consent. This data sheet is compiled with care. However, errors cannot be fully excluded and alternations might be necessary.

Preliminary Data Sheet, RIEGL VQ-860-G, 2024-02-02